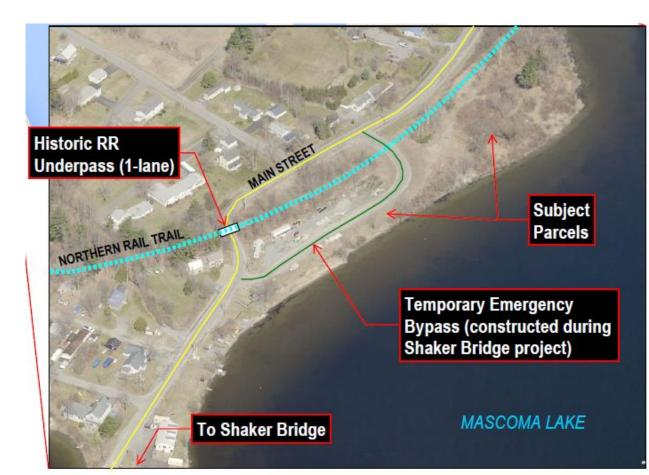


# MASCOMA LAKE RECREATIONAL HUB

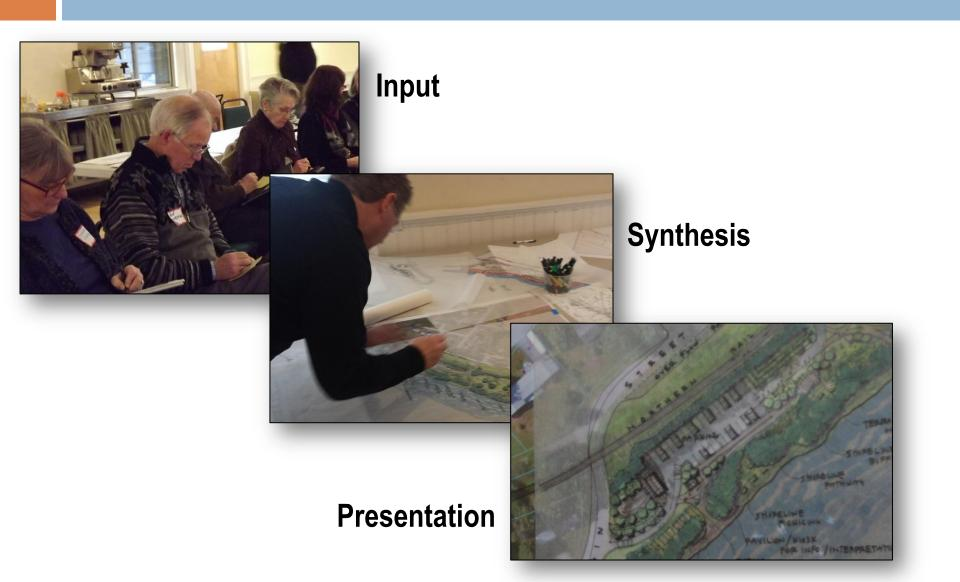
PlanNH Charette ~ Enfield, NH ~ January 2015

### Introduction

Project
Overview
How We Got
Here



### **PlanNH Charette Process**



## **The Big Picture**

### Connectivity

# **Friday's Listening Sessions**

#### What We Heard:

- Recreation area
- Four-season destination for all rail trail users
- Gathering location for events
- Handicap access
- Cared-for undeveloped land
- Public greenspace/natural area
- Park-like
- Eliminate the bypass but keep some sort of access for rare emergency vehicles
- Beach
- Swimming area

- Strict adherence to shoreline protection
- Easy grade from rail trail to beach area
- Shade Trees
- Pedestrian connection to downtown
- Pedestrian connection to LaSallette and Shaker Museum
- Shoreline protection compliance/buffer
- Environmental considerations
  - Net zero
  - Night-sky friendly



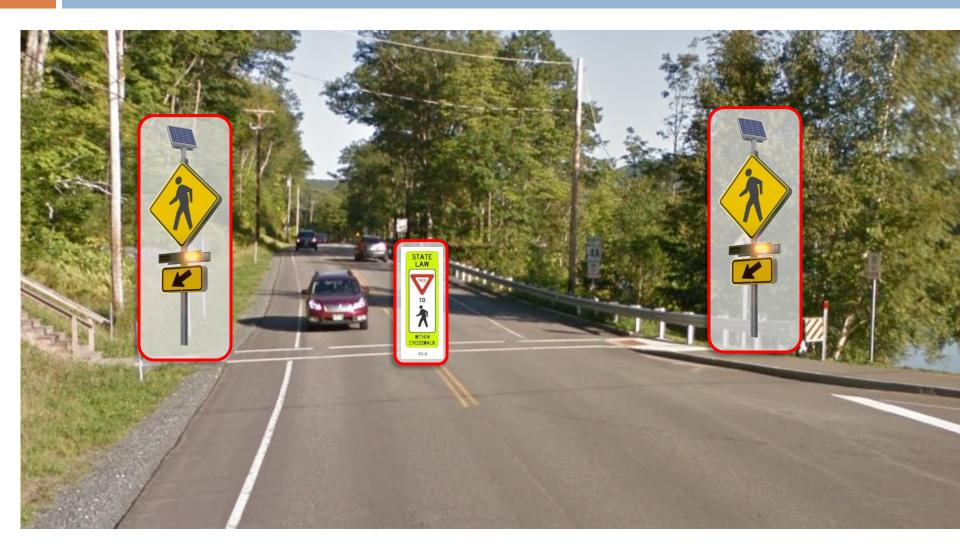
### **Proposed Improvements**

-	-
_	_

### **US 4A/Main Street Pedestrian Enhancements**



### **US 4A/Main Street Pedestrian Enhancements**



### **Next Steps**

- Need Strong Leadership / Local Champion(s)
- □ Create Win/Win Arrangement with NHDOT
  - NHDOT gets to finish Shaker Bridge project
  - Town Acquires Lots 44 & 46 (*ideally for free!*)
- Refine Plans for Lots
  - Engineering, Landscape Architecture, Permitting
- Construction Potentially Phased
  - Potential funding options: NHDOT, Enfield TIF, DRED (LWCF), Town General Fund, Private Sources/Donations

# **QUESTIONS?**

**Mascoma Lake Recreational Hub**